Transpennine Route Upgrade

Works locations TRU East of Leeds

Leeds City Council



ON TRACK TO BETTER

Works locations | TRU East of Leeds

- Slides broken down by project: E2, E3 and E4
- Transport and Works Act Order (TWAO) land or works locations are purple, all other works are in blue or green – see key opposite.
- Please see accompanying consents spreadsheet for more information on the types of consent required for the works shown in this information pack.
- Please note that the information in this information pack reflects our current understanding of the works and consents required – this is subject to change, but we will aim to communicate any significant changes as they arise.

Key

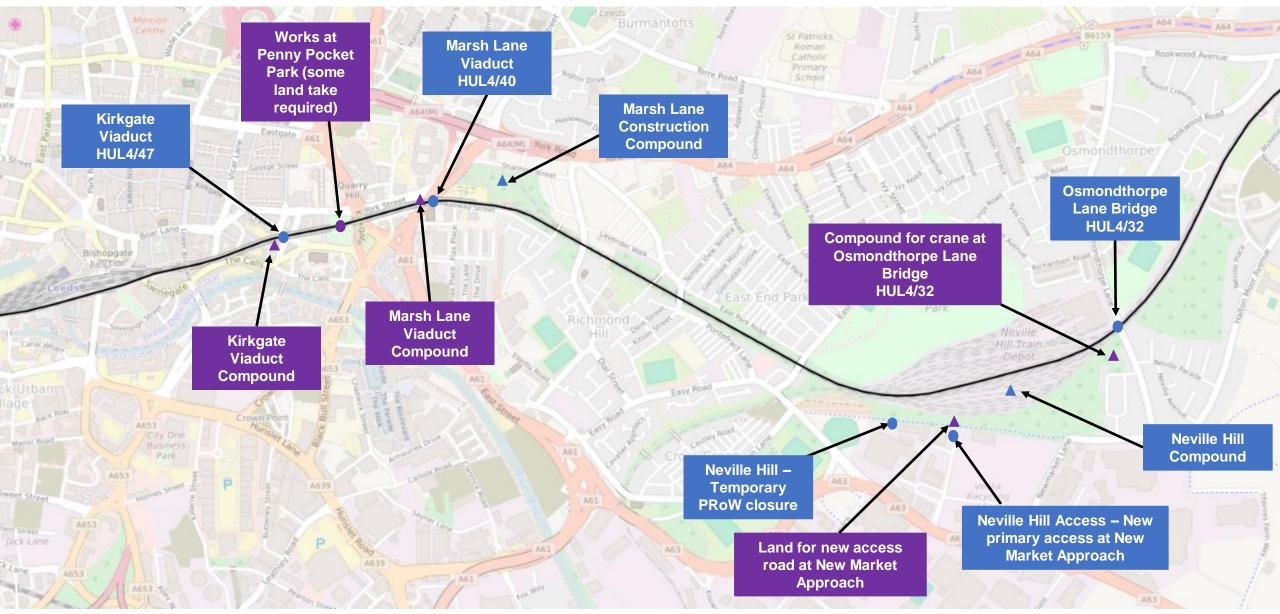
- TWAO Works (Excluding Compounds)
- TWAO Compound or Land Requirement
- Non TWAO Works (Excluding Compounds)
- Non TWAO Compound
- Non TWAO Environmental Consent





Project E2 Works locations

Project E2 - overview

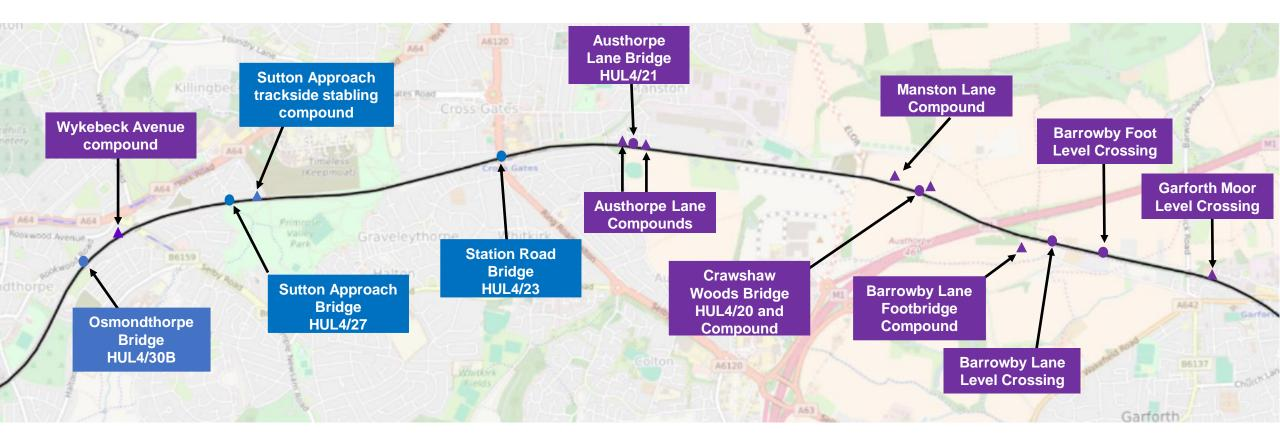


© OpenStreetMap contributors, www.openstreetmap.org/copyright

May contain elements of OS derived data © Crown copyright and database rights 2022 Ordnance Survey 0100040692



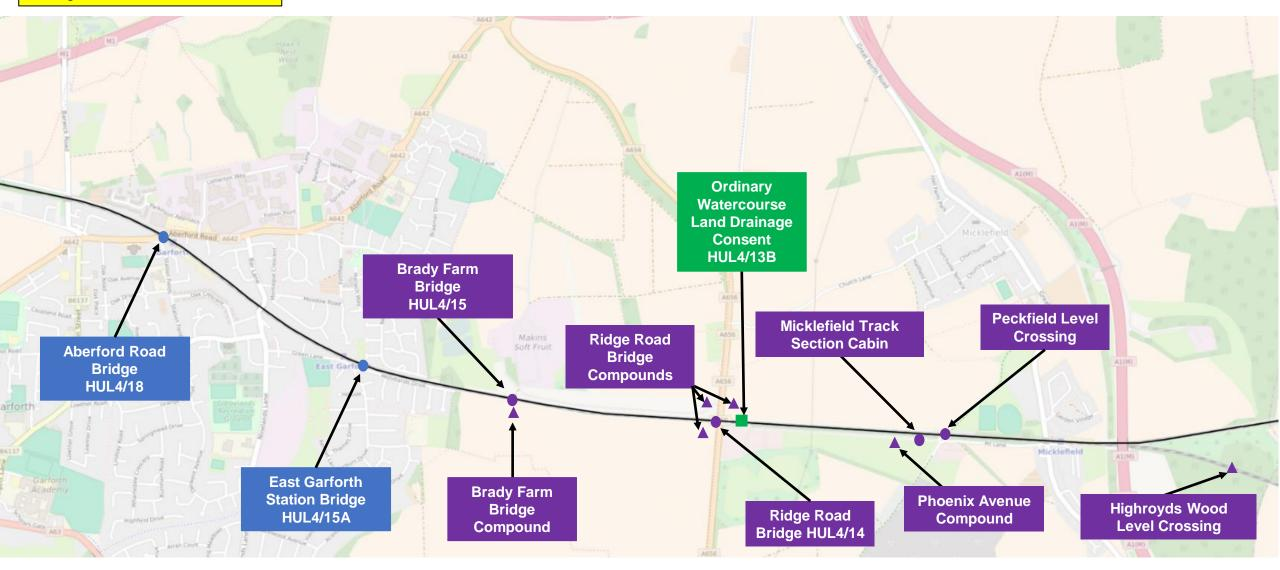
Project E3 Works locations





Project E4 Works locations

Project E4 - overview



© OpenStreetMap contributors, <u>www.openstreetmap.org/copyright</u>

May contain elements of OS derived data © Crown copyright and database rights 2022 Ordnance Survey 0100040692